The Growing Trend of Megaloads

Effectively Managing Their Challenges

Presented at: MAASTO-SCOHT Conference

Presented by: Nick Vlahos Brandon Rivenburg

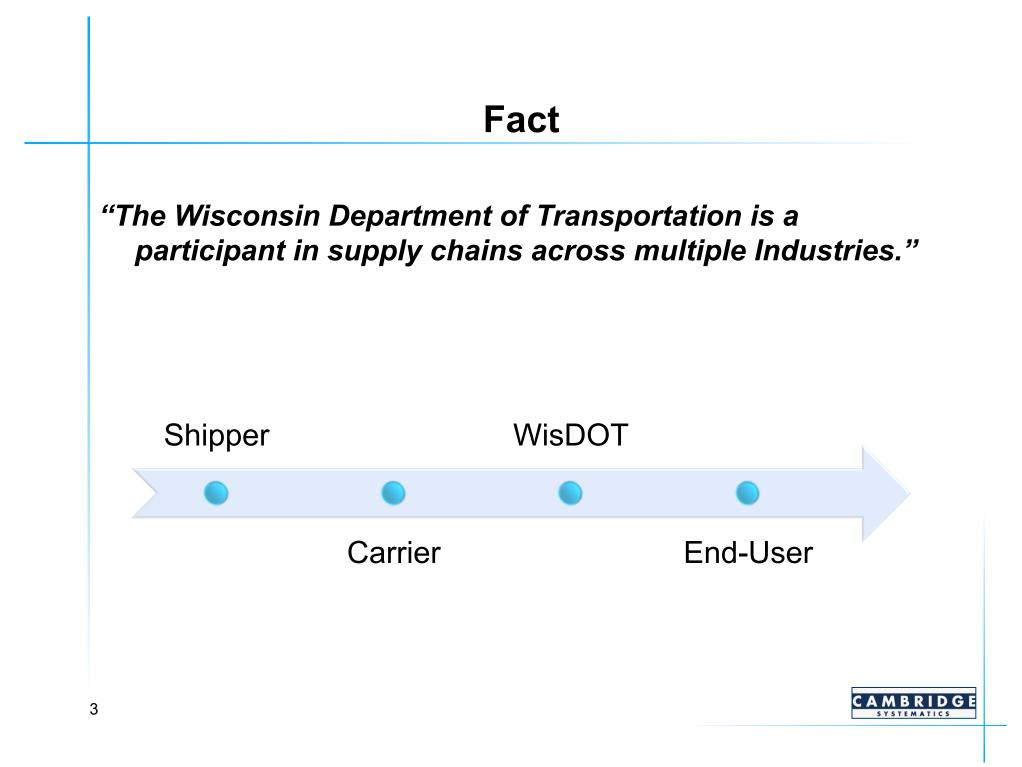
Presented on: October 17th 2011



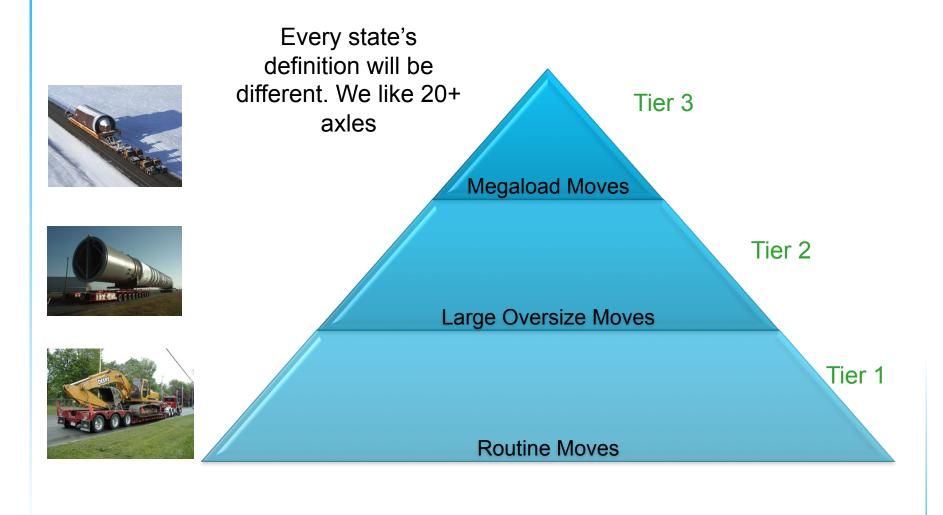
One of these is not like the others...





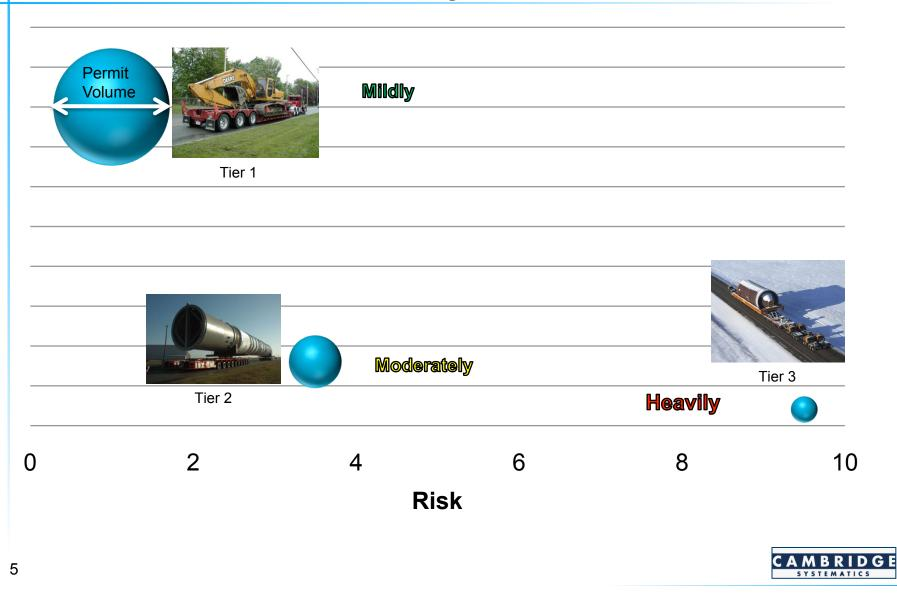


What is a Megaload?





How Much Can a Permitting Agency Damage the Supply Chain?



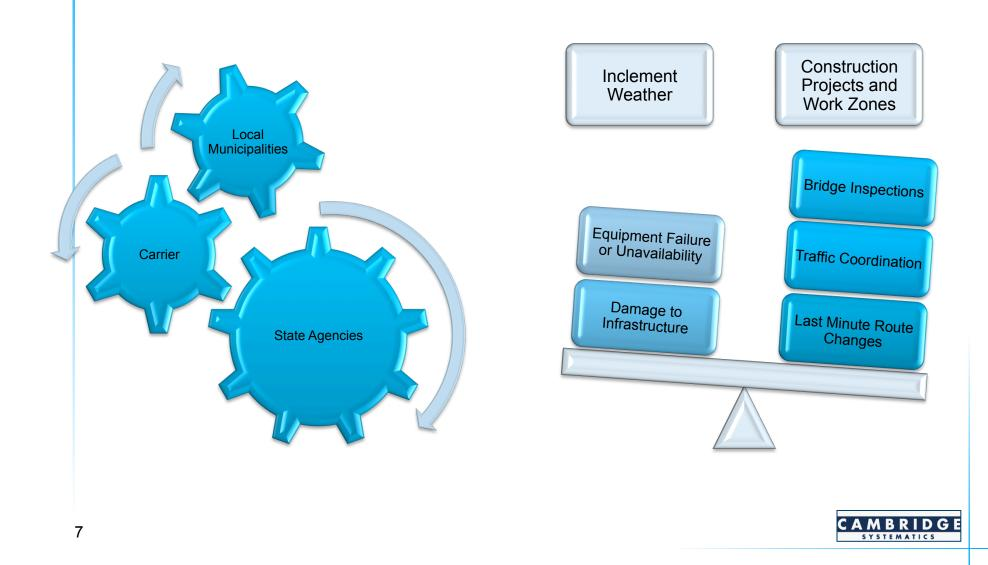
Megaload Challenges

Putting a Process Around Art

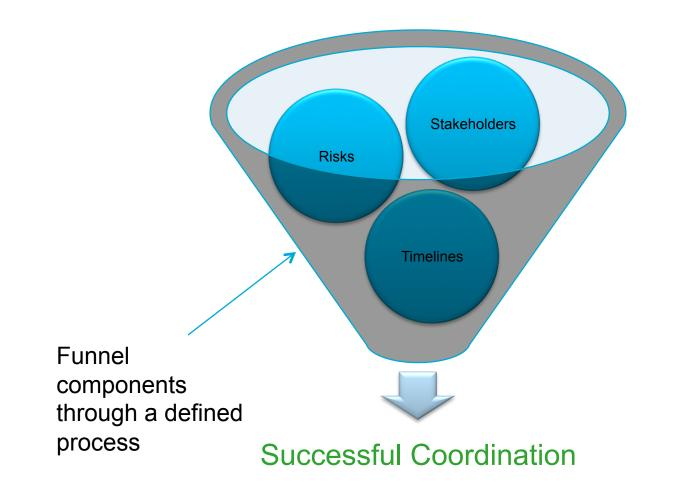
- Difficult Route Selection
- Potentially High Infrastructure Impacts
- Negatively Affects Traffic Flow
- Greatest Safety Hazard
- Lots of Required Coordination
- High Profile Moves
- Highly Sensitive Timelines



Many Moving Parts and Lots of Juggling = Greater Risks



A Process for Managing Megaload Movement





Process Operational Goals

Improved Safety

- Find suitable routes to ensure the safety of motorists is preserved
- Coordinate with government agencies and work zone planning to ensure the safety of construction workers

» Preservation of Infrastructure

- Monitor routes for megaloads to mitigate infrastructure damage
- Pre and post infrastructure inspections (when needed) allow accurate impact assessment
- More Effective Communication
 - Manage communication to create a productive environment
 - Keep all stakeholders informed

» Economic Enhancement

- DOT to become a facilitator instead of a perceived hindrance to supply chain
- Improve relationships with manufacturers and carriers
- Reduce costly delays to DOT and other stakeholders

Supply Chain Reliability

- Define process highlighting key risk factors to increase permitting reliability and consistency
- Create a proactive approach with focus on forward progress



Work Breakdown Schedule

CS has developed a pilot process to help manage risks and effectively inform stakeholders while coordinating the movement of megaloads.



"First and Last Mile" Routes

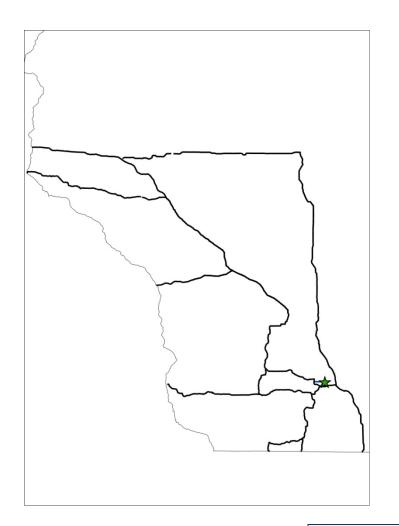
- Determine potential routes near origin and destination
- Verify stakeholders
- Identify route characteristics to consider in analysis





Connecting Routes

- Determine potential routes near origin and destination
- Verify stakeholders
- Identify route characteristics to consider in analysis





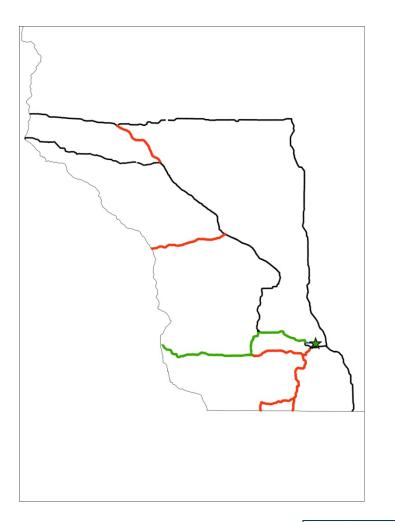
Coordination

- Stakeholder comment on potential routes
- Load-specific contingency plans
- Law enforcement needs
- Work zones accommodations
- Additional jurisdictional permits/requirements
- Utility company coordination
- Emergency services notification



Route Monitoring During Analysis

- Routes are analyzed based on geometrics and characteristics
- Routes eliminated
- Primary route identified
- Secondary candidates monitored





Expected Benefits

Agency	Carrier	Shipper
Less of a burden for already understaffed agencies	Clearer understanding of permitting process	Allows for more effective advanced planning
Promotes post trip assessment on a per move basis	Reduction in process variance	Reduction in shipping costs
Basis for future maintenance cost allocation or infrastructure programming	Increased timeline reliability	Increased timeline reliability
Provides a method of cost recovery for services and damages	Reduction in costly delays	



Where We Are

- Process piloted by WisDOT in May
- Process submitted to carriers for feedback



Questions?



